**Truckee Meadows Trails** 

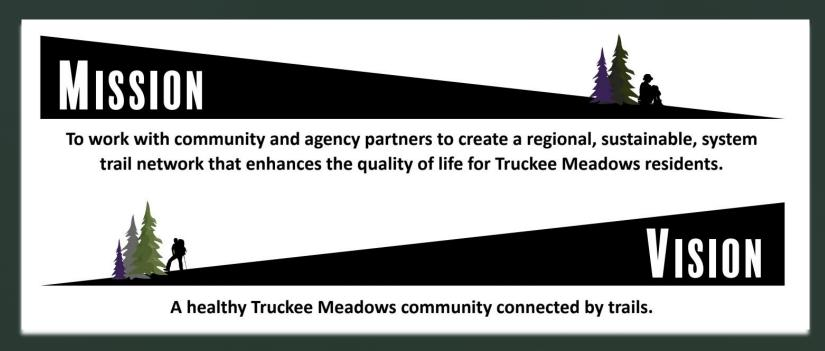
Jay Howard, Program Coordinator




Washoe County Parks Commission

Regional Trails Plan Update

### THE TRUCKEE MEADOWS TRAILS PROGRAM



2021 TRUCKEE MEADOWS
TRAIL PLAN AND REPORT




#### TMT WORKING GROUP































AND OTHER REGIONAL PARTNERS

### TRUCKEE MEADOWS TRAIL PLAN AND REPORT

### Truckee Meadows Regional Trails Plan

2021

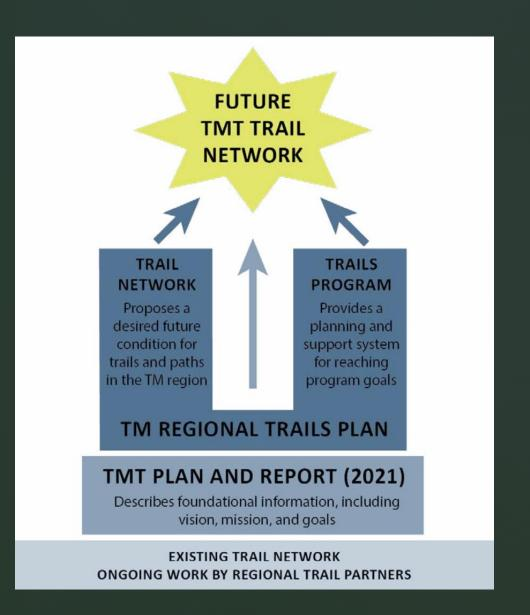
ruckee Me<mark>edows Tseils.</mark>

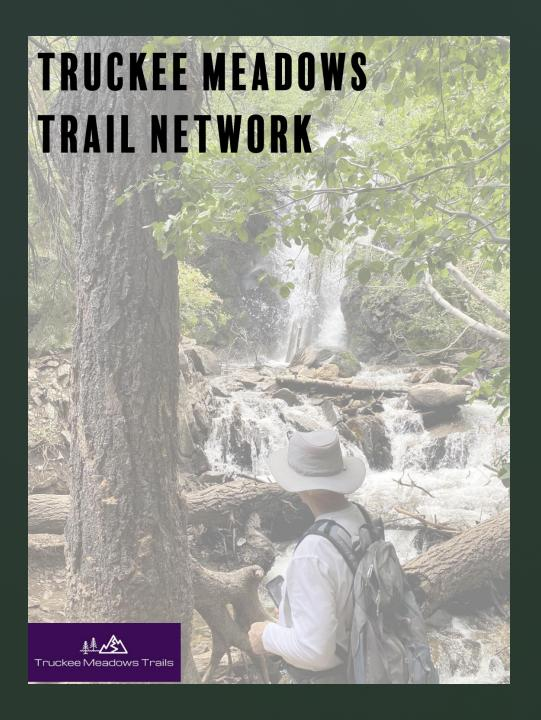
TRUCKEE MEADOWS
REGIONAL TRAILS PLAN



Truckee Meadows Trails







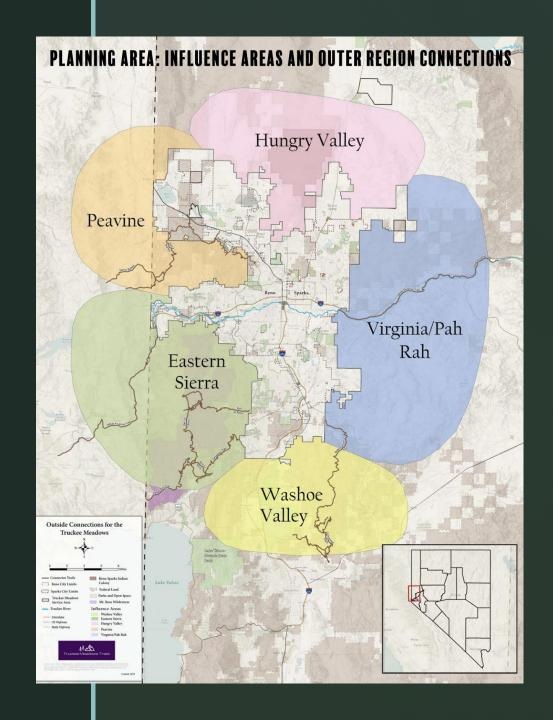
### TRUCKEE MEADOWS TRAILS

WHAT WE WANT TO DO...



## AND HOW WE'RE GOING TO GET THERE

TMT PROGRAM
WORKING GROUP



### REGIONAL TRAILS PLAN PROJECT AREA

Truckee Meadows Service Area

Influence Areas

**Outside Connections** 

### TABLE OF CONTENTS

INTRODUCTION	4
TM TRAIL NETWORK	12
Background	13
Trail Network Concept	16
Existing, Planned, and Desired Trail Alignments	22
How the Trail Network Data Should Be Used	28
TMT Project Support	28
TMT PROGRAM	38
Actions Overview	41
Working Group and Trail Program Coordinator Roles and Responsibilities	42
Strategic Actions	
Trail Network and Conceptual Projects	47
Funding Framework	48
Adoption or Integration into Other Planning	53
Public Outreach	58
Program Analysis and Monitoring	60
Tools for TMT and Partners	62
CONCLUSION	64
APPENDICES	65
Trail Network appendices	67
Program appendices	87

### Plan Sections and Strategic Actions

### KEY PLAN RECOMMENDATIONS

### **New Developments**

- new developments and easements
- consideration of trails and trailheads by agencies and developer

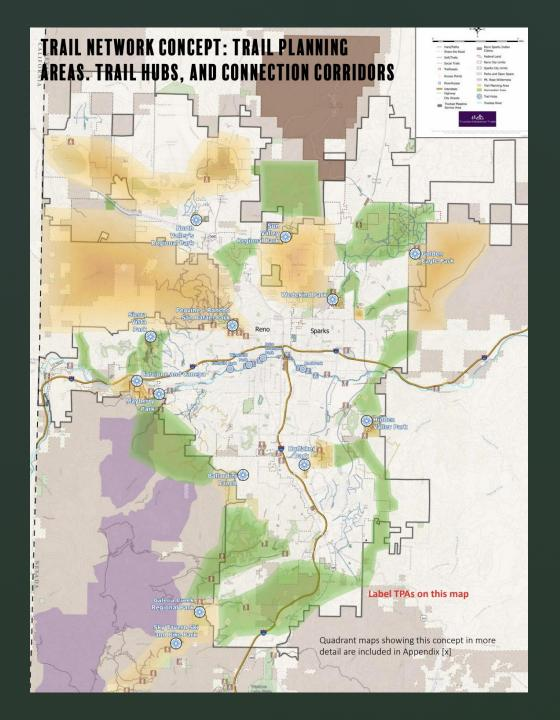
#### Collaboration on Project Planning and Implementation

- local gov and regional plans concept crosswalk and inclusion
- program involvement with land management representatives
- project management

#### Planning and Design Standards

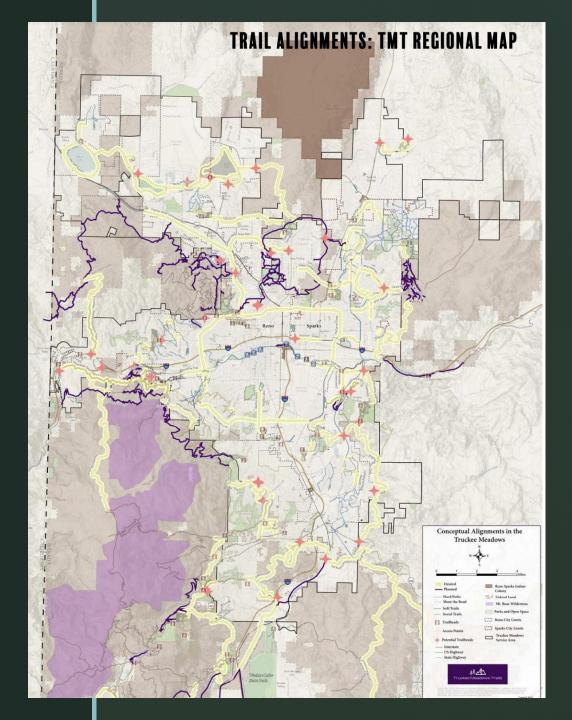
- user group and construction standards for trails
- shared use paths and protected bike lanes
- trail maintenance and upgrade

Truckee Meadows Park District

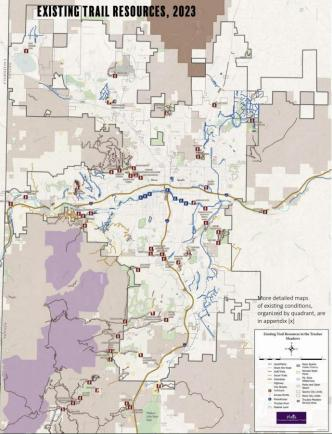


### CONCEPTUAL NETWORK MAP

PLANNING
Trail Planning Areas
Connection Corridors
Trail Hubs



# ALIGNMENTS Existing Planned Desired



### DEVELOPMENT COORDINATION SYSTEM TMRPA, TMT, Local Governments, Development Community



- encourage interaction between the plan / working group and developers.
- trigger system using trail database.
- flag developments for further coordination between all parties.

NEXT STEPS: Technical editing and WG review...then Park Commissions.

**QUESTIONS**